## Military Road Heritage Conservation Area - 1980-2016



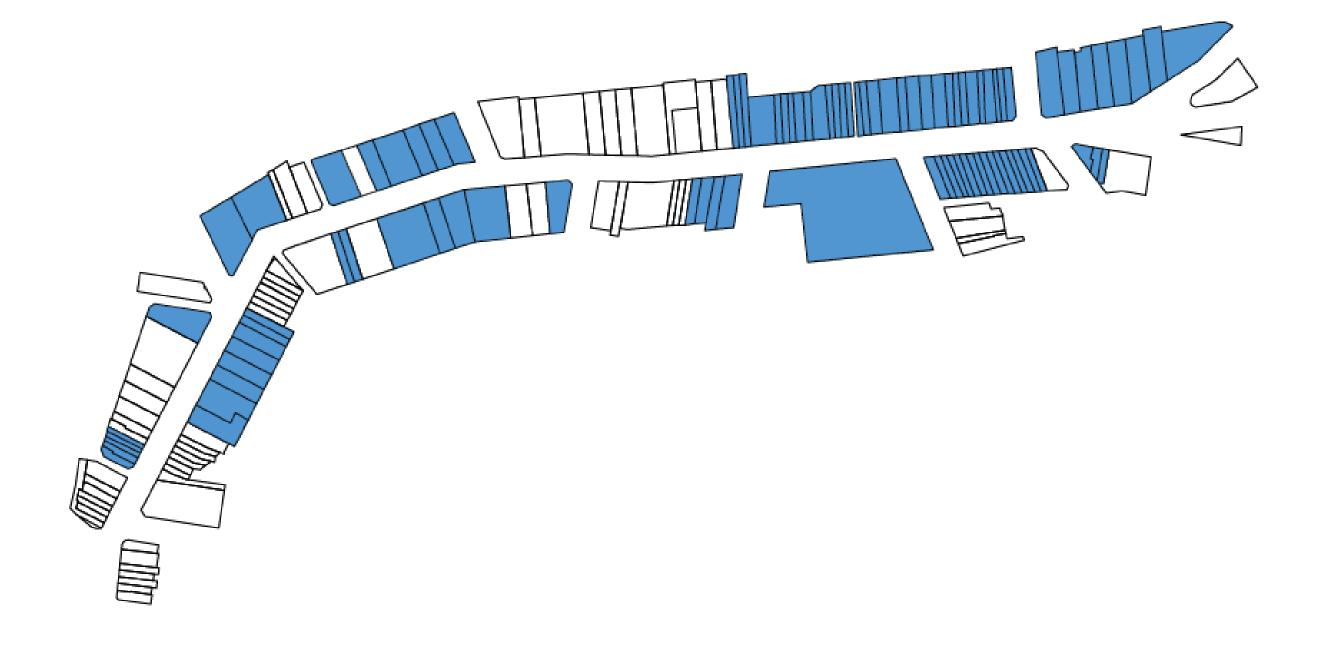
September 2016

Mosman Municipal Council

## Introduction


In August 1980, Scott Robertson, from Conservation Architects Robertson & Hindmarsh Pty Ltd completed a photographic survey of what is now the Military Road Heritage Conservation Area. This was completed as part of a National trust proposal for Military Road to be an urban conservation area. In early 2016, photos of individual properties in the Military Road Heritage Conservation area were taken as part of a heritage survey.


This document pairs photos from 1980, taken by Robertson & Hindmarsh with photos taken in 2016 to form a comparison of changes in the built form over time over these 36 years. The photos taken in 1980 are in black and white while the 2016 photos are in colour. Each comparison has the relevant address/addresses listed at the top of the page. The properties covered by this document are marked in the map below.



## 773-775 Military Road



























880 Military Road

















908 Military Road
























838 - 844 Military Road






682 - 690 Military Road











743 - 739 Military Road




**756 - 776 Military Road** 





657 - 659 Military Road




151 - 139 Middle Head Road



## 143 Middle Head Road










732 - 750 Military Road



















769 Military Road



928 - 930 Military Road









165 - 161 Military Road



**165 - 161 Military Road** 







858 - 860 Military Road











934 - 936 Military Road





